## CITY OF MARYSVILLE

## **EXECUTIVE SUMMARY FOR ACTION**

CITY COUNCIL MEETING DATE: May 9, 2016

AGENDA ITEM: Final Plat Approval Rock Creek North Division 2, Phase 5	AGENDA SECTION: New Business	
PREPARED BY:	APPROVED BY:	
Cheryl Dungan, Senior Planner	1 1 1 1 1 1 1 1 1 1 1 1 1 1 1 1 1 1 1 1	
ATTACHMENTS:		
1. Hearing Examiner's Decision dated May 26, 2005	9 1 1 2	
2. Site Plan – Phase 5	MAYOR	CAO
3. Vicinity Map		
4. Performance bond		
BUDGET CODE:	AMOUNT:	

## DESCRIPTION:

On May 26, 2005, the Snohomish County Hearing Examiner approved the preliminary plat of Rock Creek North, creating 160 lots on approximately 44.5 acres. The applicant is constructing the project in 5 phases. Phase 1 which consisted of 20 lots was constructed and recorded on July 24, 2013. Phase 2 which consists of 15 lots was constructed and recorded on February 20, 2014. Phase 3, which consists of 36 lots has been constructed and recorded on April 15, 2015.

The preliminary plat of Rock Creek North, Division 2 expires on May 25, 2016. The City of Marysville has allowed and is facilitating the timely recording of phase 5 within the plat of Rock Creek North, Division II. Phase 5 consists of 19 lots. Much of the storm drainage and sanitary sewer improvements have been completed within Phase 5. Additionally, Harbour Homes has completed all frontage improvements along 83<sup>rd</sup> Ave NE.

Harbour Homes has posted a performance bond for Phase 5 in the amount of \$1,132,841.30 for the balance of the internal work to be completed in future public right-of-way and in areas to be dedicated to the City as public improvements. The final plat notes that no building permits are available on any lot in phase 5 until all improvements have been completed and accepted by the City and the final plat.

The plat is generally located at 7227 83<sup>rd</sup> Ave NE.

RECOMMENDED ACTION: City	staff recommends the City Council approve and authorize the
Mayor to sign the Final Plat of Rock	k Creek North Division 2, Phase 5.
COUNCIL ACTION:	
and the second second	



# DECISION of the SNOHOMISH COUNTY DEPUTY HEARING EXAMINER

PLAT/PROJECT NAME: Rock Creek North

## **Hearing Examiner's Office**

Email: Hearing. Examiner@co.snohomish.wa.us

Robert J. Backstein Hearing Examiner

DATE OF DECISION:

May 26, 2005

Ed Good

Deputy Hearing Examiner

M/S 405

3000 Rockefeller Ave. Everett, WA 98201

(425) 388-3538

APPLICANT/

LANDOWNER:

Harbour Homes, Inc.

FAX (425) 388-3201

FILE NO .:

04 100385

TYPE OF REQUEST:

160 lot subdivision on 44.47 acres utilizing lot size averaging

DECISION (SUMMARY):

APPROVAL subject to precondition and conditions.

## **BASIC INFORMATION**

GENERAL LOCATION:

The property is located at 7227 83rd Avenue NE, Marysville, WA.

ACREAGE:

44.47 acres

NUMBER OF LOTS:

160

AVERAGE LOT SIZE:

5,792 square feet

MINIMUM LOT SIZE:

4,916 square feet

DENSITY:

3.60 du/ac (gross)

7.52 du/ac (net)

ZONING:

Residential-9,600 (R-9,600)

## COMPREHENSIVE PLAN DESIGNATION:

General Policy Plan Designation:

Urban Low Density Residential (4-6 du/ac)

Subarea Plan:

Marysville

Subarea Plan Designation:

Rural (1 du/2.3 ac), with an Environmentally Sensitive Area Overlay

UTILITIES:

Water/Sewer:

City of Marysville (proposed)

SCHOOL DISTRICT:

Marysville No. 25

FIRE DISTRICT:

No. 22

#### SELECTED AGENCY RECOMMENDATIONS:

Department of:

Planning and Development Services (PDS):

Public Works (DPW):

Approval subject to a precondition and conditions. Approval subject to a precondition and conditions.

## INTRODUCTION

The applicant filed the Master Application on April 20, 2004. (Exhibit 1)

The Hearing Examiner (Examiner) made a site familiarization visit on May 16, 2005

The Department of Planning and Development Services (PDS) gave proper public notice of the open record hearing as required by the county code. (Exhibits 15, 16 and 17)

A SEPA determination was made on April 7, 2005. (Exhibit 14) No appeal was filed.

The Examiner held an open record hearing on May 17, 2005, the 127<sup>th</sup> day of the 120-day decision making period. Witnesses were sworn, testimony was presented, and exhibits were entered at the hearing.

### PUBLIC HEARING

The public hearing commenced on May 17, 2005 at 9:00 a.m..

- The Examiner announced that he had read the PDS staff report, reviewed the file and viewed the area and therefore was generally apprised of the particular request involved.
- The applicant, Harbor Homes, Inc., was represented by Luay Joudeh of D. R. Strong Consulting Engineers, Inc. Snohomish County was represented by David Radabaugh of the Department of Planning & Development Services and by Andy Smith of the Department of Public Works.
- 3. Dean Fink, who owns a parcel abutting the subject site on the north, testified at the hearing with concerns about drainage, grading, vegetation, traffic, his water well, and impacts of the proposed development on his 95 year-old neighbor, Mr. Campbell, who has lived at this vicinity since 1941. Mr. Fink's attorney, Cynthia Thomas, by letter dated April 22, 2005, points out that Mr. Fink has an exclusive easement across the proposed plat and has not granted any right to cross it with a plat road.
- The hearing concluded at 10:37 a.m.

<u>NOTE</u>: The above information summarizes the information submitted to the Examiner at the hearing. However, for a full and complete record, verbatim audio tapes of the hearing are available in the Office of the Hearing Examiner.

## FINDINGS, CONCLUSIONS AND DECISION

## FINDINGS OF FACT

Based on all the evidence of record the following findings of fact entered.

- 1. The applicant, Harbour Homes, Inc., proposes a 160-lot subdivision known as Rock Creek North on 44.47 acres bounded by SR-9 on the east. The City of Marysville abuts on the west and north. The western boundary is 83<sup>rd</sup> Avenue NE. The site is bisected by a Type 4 stream with associated wetlands. The stream flows into Lake Martha. But for one bridge, the stream and all wetlands will be in Native Growth Protection Areas.
- 2. Approximately 18 acres of the site's 44.5 acres (40%) will be covered by impervious surface. Witness Fink submitted into evidence seven colored photographs showing storm water standing on his property's west corner in April 2005. The applicant responds that the storm drainage plans for the project are engineered to detain runoff and then disperse it through the Native Growth Protection Areas.
- 3. Mr. Fink points out that grading will fill between 6,600 and 10,000 trucks. He is concerned that that amount of grading and hauling might (1) damage his utilities, which are located in his easement (above-mentioned), (2) cause vibrations resulting in collapse of his unlined well, (3) remove so much vegetation that wind will blow down what trees remain, (4) cause physical or emotional harm to 95-year-old neighbor, Mr. Campbell. (Mr. Fink has 130-foot trees standing within 30-feet of his porch.)
- 4. The applicant responds that the grading is "balanced"; i.e., grading will not involve export or import of fill. (Presumptively, that results in less truck movement and noise and vibration than would be the case if the trucks were entering and leaving the site.) The applicant also responds (1) that no site work will be deep enough to cause Mr. Fink's well walls to collapse, (2) that the applicant will hire a locator service to find and mark Mr. Fink's utilities, (3) that the density of residences per acre is higher in adjoining Marysville that in the County's R-9600 zoning on the subject site and (4) Marysville has placed a condition on all plats to the north to participate in improving 87th Avenue NE to neighborhood collector standards. The applicant commented that the loss of trees and resultant risk to the stability of what trees remain is, at times, an unavoidable risk of land development.
- 5. The Examiner expressed hope that some accommodation could be found to ease the impact of such change in the vicinity on the 95-year-old neighbor but acknowledged that there is no specific requirement to do so. The Examiner finds as fact that the PDS staff report has correctly analyzed the nature of the application, the issues of concern, the application's consistency with adopted codes and policies and land use regulations, and the State Environmental Protection Act (SEPA). The staff report is hereby adopted by the Examiner as if set forth in full herein unless otherwise noted. The master list of exhibits and witnesses which is a part of this file and which exhibits were considered by the Examiner is hereby made a part of this file as if set forth in full herein.
- The project would comply with park mitigation requirements under Chapter 30.66A SCC (Title 26A SCC) by the payment of \$1,040.00 for each new single-family home.
- 7. The DPW reviewed the request with regard to traffic mitigation and road design standards. This review covered Title 13 SCC and Chapter 30.66B SCC (Title 26B SCC) as to road system capacity, concurrency, inadequate road conditions, frontage improvements, access and circulation, and dedication/deeding of right-of-way, state highway impacts, impacts on other streets and roads, and

- Transportation Demand Management. As a result of this review, the DPW has determined that the development is concurrent and has no objection to the requests subject to various conditions.
- School mitigation requirements under Chapter 30.66C SCC (Title 26C SCC) have been reviewed and set forth in the conditions.
- 9. The PDS Engineering Division has reviewed the concept of the proposed grading and drainage review pursuant to Chapter 30.63A SCC (Title 24 SCC) and recommends approval of the project subject to conditions which would be imposed during the full detailed drainage plan.
- The Snohomish County Health District has no objection to this proposal provided that public water and sewer are furnished.
- 11. Public water and sewer service will be available for this development as well as electrical power.
- 12. The property is designated Urban Low Density Residential (ULDR 4-6 du/ac) on the General Policy Plan (GPP) Future Land Use Map (FLUM) and is located within an Urban Growth Area (UGA). According to the GPP, the ULDR designation covers various subarea plan designations which would allow mostly detached housing developments on larger lot sizes. Land in this category may be developed at a density of 4-6 du/ac and one of the implementing zones is the R-9,600 zone which is the case here.
- 13. The request complies with the Snohomish County Subdivision Code, Chapter 30.41A SCC (Title 19 SCC) as well as the State Subdivision Code, RCW 58.17. The proposed plat complies with the established criteria therein and makes the appropriate provisions for public, health, safety and general welfare, for open spaces, drainage ways, streets or roads, alleys, other public ways, transit stops, potable water supplies, sanitary wastes, parks and recreation, playgrounds, schools and school grounds, and other planning features including safe walking conditions for students.
- 14. The proposal has been evaluated by PDS for compliance with the lot size averaging provisions of SCC 30.41A.240 and SCC 30.23.210. This proposal is consistent with these provisions.
- 15. The request is consistent with Section 30.70.100 SCC (Section 32.50.100 SCC), which requires, pursuant to RCW 36.70B.040, that all project permit applications be consistent with the GMACP, and GMA-based county codes.
- 16. Any finding of fact in this decision which should be deemed a conclusion is hereby adopted as such.

#### CONCLUSIONS OF LAW

Based on the findings of fact entered above the following conclusions of law are entered.

- 1. The Examiner having fully reviewed the PDS staff report, hereby adopts said staff report as properly setting forth the issues, the land use requests, consistency with the existing regulations, policies, principles, conditions and their effect upon the request. It is therefore hereby adopted by the Examiner as a conclusion as if set forth in full herein, in order to avoid needless repetition. There are no changes to the recommendations of the staff report.
- The Department of Public Works recommends that the request be approved as to traffic use subject to certain conditions.

- The request is consistent with the GMACP; GMA-based County codes; and the type and character of land use permitted on the site and the permitted density with the applicable design and development standards.
- The application should be approved subject to the following stipulations.

## PRECONDITION

The preliminary plat map (Exhibit 18) shall be modified so that the lots and access easements shall not be within Native Growth Protection Areas (NGPA).

## CONDITIONS

- A. The preliminary plat received by the Department of Planning and Development Services on April 21, 2005 (Exhibit 18), as modified by the Precondition above, shall be the approved plat configuration. Changes to the approved plat are governed by SCC 30.41A.330.
- B. Prior to initiation of any further site work; and/or prior to issuance of any development/construction permits by the county:
  - All site development work shall comply with the requirements of the plans and permits approved pursuant to Condition A, above.
  - ii. The plattor shall mark with temporary markers in the field the boundary of all Native Growth Protection Areas (NGPA) required by Chapter 30.62 SCC, or the limits of the proposed site disturbance outside of the NGPA, using methods and materials acceptable to the county.
  - iii. A Final Mitigation Plan shall be submitted for review and approval during the construction review phase of this project, based on the January 9, 2005 Conceptual Compensatory Mitigation Program by Habitat Technologies (Exhibit 4).
  - iv. Certificates of water and sewer availability shall be obtained from the City of Marysville.
- C. The following additional restrictions and/or items shall be indicated on the face of the final plat:
  - i. "The lots within this subdivision will be subject to school impact mitigation fees for the Marysville School District No. 25 to be determined by the certified amount within the Base Fee Schedule in effect at the time of building permit application, and to be collected prior to building permit issuance, in accordance with the provisions of SCC 30.66C.010. Credit shall be given for four existing parcels. Lots 1 through 4 shall receive credit."
  - ii. Chapter 30.66B SCC requires the new lot mitigation payments in the amounts shown below for each single-family residential building permit:

\$1,924.83 per lot for mitigation of impacts on county roads paid to the County,

\$2.45 per lot for impacts to Washington State Department of Transportation project DOT-22 (SR 9 at SR528) paid to the County,

04100385.doc .

\$1,222.43 per lot for impacts to the City of Marysville paid to the City. Proof of payment to the city is required.

\$205.72 per lot for impacts to the City of Arlington paid to the City. Proof of payment to the city is required.

\$74.32 per lot for TDM paid to the County per SCC 30.66B.630.

These payments are due prior to or at the time of building permit issuance for each single-family residence. Notice of these mitigation payments shall be contained in any deeds involving this subdivision or the lots therein. Once building permits have been issued all mitigation payments shall be deemed paid by the Department of Planning and Development Services.

- iii. Ten feet of right-of-way along the development's frontage and parallel with 83<sup>rd</sup> Avenue NE shall be dedicated to Snohomish County on the final recorded plat. [SCC 30.66B.510, SCC 30.66B.520]
- All Critical Areas shall be designated Native Growth Protection Areas (NGPA) (unless other agreements have been made) with the following language on the face of the plat;

"All NATIVE GROWTH PROTECTION AREAS shall be left permanently undisturbed in a substantially natural state. No clearing, grading, filling, building construction or placement, or road construction of any kind shall occur, except removal of hazardous trees. The activities as set forth in SCC 32.10.110(29)(a), (c), and (d) are allowed when approved by the County."

## D. Prior to recording of the final plat:

- i. The developer shall pay the County \$1,040.00 per new dwelling unit as mitigation for parks and recreation impacts in accordance with Chapter 30.66A SCC; provided, however, the developer may elect to postpone payment of the mitigation requirement until issuance of a building permit for that lot. The election to postpone payment shall be noted by a covenant placed on the face of the recorded plat and included in the deed for each affected lot within the subdivision.
- ii. Urban frontage improvements shall be constructed along the parcel's frontage on 83rd Avenue NE to the specifications of the Department of Public Works. [SCC 30.66B.410]
- iii. A waiting area 10 foot by 15 feet for school children shall be constructed along the development on 83<sup>rd</sup> Avenue NE to the specifications of the Department of Public Works. [RCW 58.17.110]
- Public road access shall be provided to all lots within the development [SCC 30.24.052].
- v. Native Growth Protection Area boundaries (NGPA) shall have been permanently marked on the site prior to final inspection by the county, with both NGPA signs and adjacent markers which can be magnetically located (e.g.: rebar, pipe, 20 penny nails, etc.). The plattor may use other permanent methods and materials provided they are first approved by the county. Where an NGPA boundary crosses another boundary (e.g.: lot, tract, plat, road, etc.), a rebar marker with surveyors' cap and license number must be placed at the line crossing.

NGPA signs shall have been placed no greater than 100 feet apart around the perimeter of the NGPA. Minimum placement shall include one Type 1 sign per wetland, and at least one Type 1 sign shall be placed in any lot that borders the NGPA, unless otherwise approved by the county biologist. The design and proposed locations for the NGPA signs shall be submitted to the Land Use Division for review and approval prior to installation.

- vi. The final wetland mitigation plan shall be completely implemented.
- vii. The following easement shall be extinguished:
  - a. Snohomish County Auditor's File Number (AFN) 8905110242
  - b. AFN 7808020195 and 8811290342
  - c. AFN 8906010223
- viii. The area of the easement (Auditor's File Number 8603280301, as amended by Auditor's File Number 8905160403) intersected by the north stub of 85<sup>th</sup> Avenue NE to the north boundary of the plat shall be constructed to public road standards if the adjacent property to the east (Tax Parcel Number 300525-002-017-00) develops or the easement is extinguished prior to final plat approval.
- E. All development activity shall conform to the requirements of Chapter 30.63A SCC.

Nothing in this permit/approval excuses the applicant, owner, lessee, agent, successor or assigns from compliance with any other federal, state or local statutes, ordinances or regulations applicable to this project.

Preliminary plats which are approved by the county are valid for five (5) years from the date of approval and must be recorded within that time period unless an extension has been properly requested and granted pursuant to SCC 30.41A.300.

5. Any conclusion in this decision which should be deemed a finding of fact is hereby adopted as such.

## DECISION:

The request for a 160 lot subdivision utilizing lot size averaging is hereby APPROVED, subject to the precondition and conditions set forth in Conclusion 4, above.

Decision issued this 26th day of May, 2005.

Ed Good, Deputy Hearing Examiner

## EXPLANATION OF RECONSIDERATION AND APPEAL PROCEDURES

The decision of the Hearing Examiner is final and conclusive with right of appeal to the County Council. However, reconsideration by the Examiner may also be sought by one or more parties of record. The following paragraphs summarize the reconsideration and appeal processes. For more information about reconsideration and appeal procedures, please see Chapter 30.72 SCC and the respective Examiner and Council Rules of Procedure.

## Reconsideration

Any party of record may request reconsideration by the Examiner. A petition for reconsideration must be filed in writing with the Office of the Hearing Examiner, 2<sup>nd</sup> Floor, County Administration-East Building, 3000 Rockefeller Avenue, Everett, Washington, (Mailing Address: M/S #405, 3000 Rockefeller Avenue, Everett WA 98201) on or before <u>JUNE 6, 2005</u>. There is no fee for filing a petition for reconsideration. "The petitioner for reconsideration shall mail or otherwise provide a copy of the petition for reconsideration to all parties of record on the date of filing." [SCC 30.72.065]

A petition for reconsideration does not have to be in a special form but must: contain the name, mailing address and daytime telephone number of the petitioner, together with the signature of the petitioner or of the petitioner's attorney, if any; identify the specific findings, conclusions, actions and/or conditions for which reconsideration is requested; state the relief requested; and, where applicable, identify the specific nature of any newly discovered evidence and/or changes proposed by the applicant.

The grounds for seeking reconsideration are limited to the following:

- (a) The Hearing Examiner exceeded the Hearing Examiner's jurisdiction;
- (b) The Hearing Examiner failed to follow the applicable procedure in reaching the Hearing Examiner's decision;
- (c) The Hearing Examiner committed an error of law;
- (d) The Hearing Examiner's findings, conclusions and/or conditions are not supported by the record;
- (e) New evidence which could not reasonably have been produced and which is material to the decision is discovered; or
- (f) The applicant proposed changes to the application in response to deficiencies identified in the decision.

Petitions for reconsideration will be processed and considered by the Hearing Examiner pursuant to the provisions of SCC 30.72.065. Please include the County file number in any correspondence regarding this case.

## Appeal

An appeal to the County Council may be filed by any aggrieved party of record. Where the reconsideration process of SCC 30.72.065 has been invoked, no appeal may be filed until the reconsideration petition has been disposed of by the hearing examiner. An aggrieved party need not file a petition for reconsideration but may file an appeal directly to the County Council. If a petition for reconsideration is filed, issues subsequently raised by that party on appeal to the County Council shall be limited to those issues raised in the petition for reconsideration. Appeals shall be addressed to the Snohomish County Council but shall be filed in writing with 04100385.doc

the Department of Planning and Development Services, 2<sup>nd</sup> Floor, County Administration-East Building, 3000 Rockefeller Avenue, Everett, Washington (Mailing address: M/S #604, 3000 Rockefeller Avenue, Everett, WA 98201) on or before <u>JUNE 9, 2005</u> and shall be accompanied by a filing fee in the amount of five hundred dollars (\$500.00); PROVIDED, that the filing fee shall not be charged to a department of the County or to other than the first appellant; and PROVIDED FURTHER, that the filing fee shall be refunded in any case where an appeal is dismissed without hearing because of untimely filing, lack of standing, lack of jurisdiction or other procedural defect. [SCC 30.72.070]

An appeal must contain the following items in order to be complete: a detailed statement of the grounds for appeal; a detailed statement of the facts upon which the appeal is based, including citations to specific Hearing Examiner findings, conclusions, exhibits or oral testimony; written arguments in support of the appeal; the name, mailing address and daytime telephone number of each appellant, together with the signature of at least one of the appellants or of the attorney for the appellant(s), if any; the name, mailing address, daytime telephone number and signature of the appellant's agent or representative, if any; and the required filing fee.

The grounds for filing an appeal shall be limited to the following:

- (a) The decision exceeded the Hearing Examiner's jurisdiction;
- (b) The Hearing Examiner failed to follow the applicable procedure in reaching his decision;
- (c) The Hearing Examiner committed an error of law; or
- (d) The Hearing Examiner's findings, conclusions and/or conditions are not supported by substantial evidence in the record. [SCC 30.72.080]

Appeals will be processed and considered by the County Council pursuant to the provisions of Chapter 30.72 SCC. Please include the County file number in any correspondence regarding the case.

## Staff Distribution:

Department of Planning and Development Services: David Radabaugh

Department of Public Works: Andrew Smith

The following statement is provided pursuant to RCW 36.70B.130: "Affected property owners may request a change in valuation for property tax purposes notwithstanding any program of revaluation." A copy of this Decision is being provided to the Snohomish County Assessor as required by RCW 36.70B.130.

This decision is binding but will not become effective until the above precondition(s) have been fulfilled and acknowledged by the Department of Planning and Development Services (PDS) on the original of the instant decision. Document(s) required for fulfillment of the precondition(s) must be filed in a complete, executed fashion with PDS not later than May 20, 2000

- "Fulfillment" as used herein means recordation with the County Auditor, approval/acceptance by the County Council and/or Hearing Examiner, and/or such other final action as is appropriate to the particular precondition(s).
- 2. One and only one six month period will be allowed for resubmittal of any required document(s) which is (are) returned to the applicant for correction.
- 3. This conditional approval will automatically be null and void if all required precondition(s) have not been fulfilled as set forth above; PROVIDED, that:
  - A. The Examiner may grant a one-time extension of the submittal deadline for not more than twelve (12) months for just cause shown if and only if a written request for such extension is received by the Examiner prior to the expiration of the original time period; and
  - B. The submittal deadline will be extended automatically an amount equal to the number of days involved in any appeal proceedings.

## ACKNOWLEDGMENT OF FULFILLMENT OF PRECONDITIONS

The above imposed precondition(s) having been fulfilled by	by the applicant and/or the successors	in interest, the
Department of Planning and Development Services hereb	by states that the instant Decision is	effective as of
Certified by:		
	(Name)	

(Title)

Parties of Record Register 04-100385 SD ROCK CREEK NORTH HRG: 5/17/05 UPDATED 5/25/05(KD) 04100385 KW HARBOUR HOMES INC 906 SE EVERETT MALL WAY EVERETT WA 98208 SNOHOMISH HEALTH DISTRICT BRENT RAASINA 3020 RUCKER AVE SUITE 104 EVERETT WA 98201-3900

SNO CO DEPT OF PUBLIC WORKS ANDREW SMITH 3000 ROCKEFELLER AVE M/S 607 EVERETT WA 98201 SNO CO PLAN & DEV/LAND USE DIV DAVID RADABAUGH 3000 ROCKEFELLER AVE M/S 604 EVERETT WA 98201 DR STRONG CONSULTING LUAY JOUDEH/JAMES BARNETT 10604 NE 38TH PL #101 KIRKLAND WA 98033

JOHN SIGLER 7025 83RD AVE NE MARYSVILLE WA 98270 NORMAN C WEBB 7125 83RD AVE NE MARYSVILLE WA 98270 JOHN W HOLTUM 2754 S IRENELLA LN CAMANO ISLAND WA 98292

DAVID KELLER 6911 83RD AVE NE MARYSVILLE WA 98270 NEDRA SHUMAKER 7003 83RD AVE NE MARYSVILLE WA 98270 MJ SCOTT 509 OLIVE WAY #533 SEATTLE WA 98104

FAMILY QUALITY CONST & DEV II 11406 AIRPORT RD EVERETT WA 98204 DEAN FINK 7131 83RD AVE NE MARYSVILLE WA 98270-6525 REAL PROPERTY LAW GROUP CYNTHIA THOMAS 1218 THIRD AVE, SUITE 1900 SEATTLE WA 98101

MARYSVILLE SCHOOL DISTRICT JOSEPH LEGARE 4220 80TH ST NE MARYSVILLE WA 98270-3498 CITY OF MARYSVILLE LIBBY GRAGE 80 COLUMBIA AVE MARYSVILLE WA 98270

#### ROCK CREEK NORTH DIVISION 2. PHASE 5

A REPLAT OF TRACT 999, ROCK CREEK NORTH DIVISION 2, PHASE 1, A.F.N. 201307245001. A PORTION OF THE NW 1/4 OF THE NW 1/4, SEC. 25, TWP. 30N., RGE. 5E., W.M., CITY OF MARYSVILLE, SNOHOMISH COUNTY, WASHINGTON

RECORDING NO.	VOL/PG
	SHEET 1 OF 6

LEGAL DESCRIPTION

TRACT 998, ROCK CREEK NORTH DIVISION 2, PHASE 1, ACCORDING TO THE PLAT THEREOF RECORDED UNDER RECORDING NUMBER 201307245001, RECORDS OF SNOHOMISH COUNTY, WASHINGTON.

SITUATE IN THE COUNTY OF SNOHOMISH, STATE OF WASHINGTON.

DEDICATION

NOW ALL MEN (PERSONS) BY THESE PRESENTS THAT HARBOUR HOMES LLC, A WASHINGTON LIMITED LIABILITY COMPANY, THE UNDERSIGNED OWNER, IN FEE SIMPLE OF THE LAND HERBEY PLATED, HERBEY DECLARE THIS PLAT AND DEDICATE TO THE USE OF THE PUBLIC PROPERTY ALL STRETS, AKENLES, PLACES AND SEMER ASSIGNED AN WAITEVER PUBLIC PROPERTY THE PROPERTY OF THE

FOLLOWING ORIGINAL REASONABLE GRADING OF THE ROADS AND WAYS HEREON, NO DRAINAGE WATERS ON ANY LOT OR LOTS SHALL BE DIVERTED OR BLOCKED FROM THEIR NATURAL COURSE SO AS TO DISCHARGE UPON ANY PUBLIC ROAD RIGHTS—OF—WAY TO HAMPER PROPER ROAD ORIGINAS—OF THE DIVER OF ANY LOT OR LOTS, PRIDE TO MAKING ANY ALTERATION IN THE DRAINAGE SYSTEM AFTER THE RECORDING OF THE PLAT, MUST MAKE APPLICATION TO AND RECEIVE APPROVAL FROM THE DIRECTOR OF THE DEPARTMENT OF PUBLIC WORKS FOR SAID ALTERATION. ANY BLOCKSING OF DRAINAGE WATERS IN CLUZYRTS OR DRAINS OF ARROUND HE DIRECTOR OF THE DIRECTOR OF THE OF ANY LOT SHALL BE DONE BY ARROUND HE EXPENSE OF SUCH OWNER.

TRACTS 999, 998 AND 996 ARE NGPA/OPEN SPACE TRACTS AND ARE HEREBY GRANTED AND CONVEYED, TOGETHER WILL ALL MAINTENANCE OBLIGATIONS TO THE ROCK CREEK NORTH DIVISION 2 HOMEOWNERS ASSOCIATION.

TRACT 997 IS A FUTURE (STORM DRAINAGE TRACT) AND IS HEREBY RESERVED BY THE DEVELOPER. FOLLOWING COMPLETION OF CONSTRUCTION AND THE RE-RECORDING OF THE FINAL PLAT SAID TRACT WILL BE DEDICATED TO THE CITY OF MARYSVILLE FOR PUBLIC STORM DRAINAGE PURPOSES. SAID TRACT IS SUBJECT TO THE APPROVED PREIMMARY PLAT MAP AND CONDITIONS OF APPROVAL CONTAINED WITHIN SNOHOMISH COUNTY FILE NO. ZA 05-118415. THE DEVELOPER, IS HEREBY RESPONSIBLE FOR THE MAINTENANCE OF SAID TRACT, UNIT. SAID DEDICATION OCCURS.

TRACT 995 IS A FUTURE RIGHT OF WAY TRACT AND IS HEREBY RESERVED BY THE DEVELOPER. FOLLOWING COMPLETION OF CONSTRUCTION AND THE RE-RECORDING OF THE RINAL PLAT SAID TRACT WILL BE OBTIGATED TO THE CITY OF MARYSWILLE FOR PUBLIC ROAD PURPOSES. SAID TRACT IS SUBJECT TO THE APPROVED PERLIMINARY PLAT MAP AND CONDITIONS OF APPROVAL CONTAINED WITHIN SNOHOWISH COUNTY FILE NO. ZA 05-118415. THE DEVELOPER, IS HEREBY RESPONSIBLE FOR THE MAINTENANCE OF SAID TRACT (J. WITH. SAID DEDICATION OCCUR.)

THE HOA SHALL REMAIN IN EXISTENCE UNLESS AND UNTIL ALL LOTS WITHIN THIS SUBDIVISION HAVE ASSUMED COMMON OWNERSHIP OF THOSE TRACTS PREVIOUSLY OWNED BY THE HOA. IN THE EVENT THAT THE HOA SHOULD BE DISSOURCE, THEN EACH LOT SHALL HAVE AN EOUAL AND HOWINDED OWNERSHIP INTEREST IN THE TRACTS PREVIOUSLY OWNED BY THE HOA AS WELL AS RESPONSIBILITY FOR MAINTAINING THE TRACTS. MEMBERSHIP IN THE HOA AND PAYMENT OF DUES OR OTHER SHELL AS RESPONSIBILITY FOR MAINTAINING THE TRACTS. MEMBERSHIP IN THE HOA AND PAYMENT OF DUES OR OTHER ASSESSMENTS FOR MAINTENANCE PURPOSES SHALL BE A REQUIREMENT OF LOT OWNERSHIP, AND SHALL REMAIN AN APPORTENANCE TO AND INSEPRABBLE FROM EACH LOT. THIS COVENANT SHALL BE BROWING UPON AND INJURE TO THE BENEFIT OF THE HOA OF ALL LOTS WITHIN THE SUBDIVISION AND ALL OTHERS HAVING ANY INTEREST IN THE TRACTS OR

N WITNESS WHE	REOF, WE HAVE	SET OUR HANDS	AND SEALS THIS	DAY OF	_, 2016.
---------------	---------------	---------------	----------------	--------	----------

HARBOUR HOMES LLC, A WASHINGTON LIMITED LIABILITY COMPANY

**ACKNOWLEDGMENTS** 

COUNTY OF

I CERTIFY THAT I KNOW OR HAVE SAISFACTORY EXDEBUGE THAT.
STATED THAT HE WAS AUTHORIZED TO EXECUTE THE INSTRUMENT AND ACKNOWLEDGED IT AS THE
OF HARBOUR HOMES LLC, A WASHINSTON LIMITED LIABILITY COMPANY, TO BE THE FREE AND VOLUNTARY ACT OF SUCH PARTY
FOR THE USES AND PURPOSES WENTIONED IN THIS INSTRUMENT.

TITLE

MY APPOINTMENT EXPIRES\_

11	1	K	Įγ	AL	2	
11	41	likir	-0	111	10	7

ED AND APPROVED THIS \_\_\_\_ DAY OF \_\_ . 2016.

CITY ENGINEER

EXAMINED AND APPROVED THIS \_\_\_\_\_ DAY OF \_\_\_\_\_\_ 2016.

COMMUNITY DEVELOPMENT DIRECTOR

EXAMINED, FOUND TO BE IN CONFORMITY WITH APPLICABLE ZONING AND OTHER LAND USE CONTROLS, AND APPROVED THIS \_\_\_\_ DAY OF

MAYOR, CITY OF MARYSVILLE

ATTEST: CITY CLERK

TREASURER'S CERTIFICATE

I HEREBY CERTIFY THAT ALL STATE AND COUNTY TAXES HERETOFORE LEVED AGAINST THE PROPERTY DESCRIBED HEREIN, ACCORDING TO THE BOOKS AND RECORDS OF MY OFFICE, HAVE BEEN FULLY PAID AND DISCHARGED, INCLUDING TAXES.

TREASURE, SNOHOMISH COUNTY

AUDITOR'S CERTIFICATE

FILED FOR RECORD AT THE REQUEST OF HARBOUR HOMES LLC, THIS \_\_\_\_\_ DAY OF \_

AT \_\_\_\_\_\_ MINUTES PAST \_\_\_\_M. AND RECORDED IN VOLUME \_\_\_\_ OF PLATS, PAGE(S)

AFN \_ \_ RECORDS OF SNOHOMISH COUNTY, WASHINGTON.

AUDITOR SNOHOWISH COUNTY

BY: DEPUTY COUNTY AUDITOR

SURVEYOR'S NOTES

ALL TITLE INFORMATION SHOWN ON THIS MAP HAS BEEN EXTRACTED FROM CHICARD TITLE INSURANCE COMPANY SUBDIVISION GUARANTEC, CERTIFICATE NUMBERS 500038313 DATED FEBRUARY 24, 2016, IN PREPARING THIS MAP, D.R. STRONG CONSULTING EXCINENCES INC. HAS CONDUCTED NO INDEPENDENT TITLE SEARCH NOR IS D.R. STRONG CONSULTING EXCINENCES INC. HAS CONDUCTED NO INDEPENDENT TITLE SEARCH NOR IS D.R. STRONG CONSULTING NOWN ON THE MAP AND DISCLOSED BY REFERENCE CHICAGO TITLE CHAPTER OF SURVEYED PROPERTY OTHER THAN THOSE SHOWN ON THE MAP AND DISCLOSED BY REFERENCED CHICAGO TITLE CHAPTER PROPERTY CERTIFICATE. D.R. STRONG CONSULTING ENGINEES INC. HAS RELIZED WOLLY OF CHAPTER THIS SURVEY. AND THEREFORE D.R. STRONG CONSULTING ENGINEERS INC. QUALIFIES THE MAP'S ACCURACY AND COMPLETENESS TO THAT

2. ALL SURVEY CONTROL INDICATED AS "FOUND" WAS RECOVERED FOR THIS PROJECT IN MARCH, 2005, EXCEPT AS NOTED OTHERWISE.

3. PROPERTY AREA = 339.286± SQUARE FEET (7.7889± ACRES).

4. ALL DISTANCES ARE IN FEET.

5. THIS IS A FIELD TRAVERSE SURVEY. A LEICA FIVE SECOND COMBINED ELECTRONIC TOTAL STATION WAS USED TO MEASURE THE ANGULAR AND DISTANCE RELATIONSHIPS BETWEEN THE CONTROLLING MONUMENTATION AS SHOWN. CLOSURE RATIOS OF THE TRAVERSE MET OR EXCEEDED THOSE SPECIFIED IN WAS 232—130—900. ALL MEASURING INSTRUMENTS AND EQUIPMENT ARE MAINTAINED IN ADJUSTMENT ACCORDING TO MANUFACTURER'S SPECIFICATIONS.

LAND SURVEYOR'S CERTIFICATE

HURREN CERTIFY THAT THE PLAT OF ROCK CREEK KORTH DIVISION 2, PHASE 5 IS BASED UPON AN ACTUAL SURVEY AND SUBDIVISION OF SECTION 2.5 TOWNSHIP SO NORTH, RANGE 5 EAST, WAI, AS REQUIRED BY STATE STATUTES; THAT THE DISTANCES, COURSES AND ANGLES ARE SHOWN THEREON CORRECTLY: THAT THE MONIMENTS SHALL BE SET AND LOT AND BLOCK CORNERS SHALL BE STAKED CORRECTLY ON THE GROUND, FOLLOWING COMPLETION OF CONSTRUCTION OF THE STEE IMPROVEMENTS AND THAT I HAVE FULLY COMPUED WITH THE PROVISIONS OF THE STATE AND LOCAL STATUTES AND THAT I HAVE FULLY COMPUED WITH THE PROVISIONS OF THE STATE AND LOCAL STATUTES AND LOCAL STATUTES AND THE STATE AND LOCAL STATUTES AND THE STATE AND LOCAL STATUTES AND LOCAL STATUTE

STEPHEN J. SCHREI, PROFESSIONAL LAND SURVEYOR. STEPHEN J. SCHREI, PROFESSIONAL L. CERTIFICATE NO. 37555 D.R. STRONG CONSULTING ENGINEERS 620 7TH AVENUE KIRKLAND, WASHINGTON 98033 PHONE: (425) 827-3063



D.R. STRONG CONSULTING ENGINEERS ENGINEERS PLANNERS SURVEYORS 620 7TH AVENUE KIRKLAND, WA 98033 O 425.827.3063 F 425.827.2429

www.drstrong.com

PROJECT NO. 11034

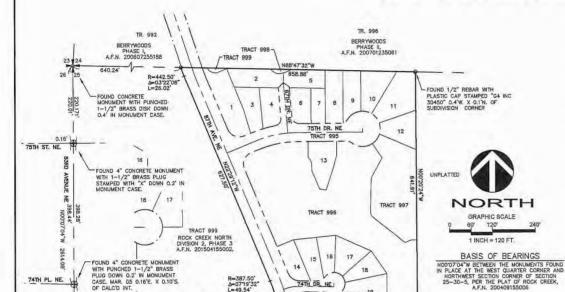
A.F.N.

RECORDING NO.

SHEET 2 OF 6

VOL/PG

A REPLAT OF TRACT 999, ROCK CREEK NORTH DIVISION 2, PHASE 1, A.F.N. 201307245001, A PORTION OF THE NW 1/4 OF THE NW 1/4, SEC. 25, TWP. 30N., RGE. 5E., W.M., CITY OF MARYSVILLE, SNOHOMISH COUNTY, WASHINGTON



574'50'20"W(R

EASEMENT PROVISIONS

UNPLATTED

PRIOR APPROVAL MUST BE OBTAINED FROM THE CITY OF MARYSVILLE CITY ENGINEER BEFORE ANY STRUCTURES, FILL OR OBSTRUCTIONS, INCLUDING FENCES ARE LOCATED WITHIN ANY DRAINAGE EASEMENT OR DELINEATED FLOOD

1. AN EASEMENT IS HEREBY RESERVED FOR AND GRANTED TO ALL UTILITIES SERVING THE SUBJECT PLAT AND THEIR RESPECTIVE SUCCESSORS AND ASSIGNS, UNDER AND UPON THE EXTEROR TO FEET PARALLEL WITH AND ADJOINING THE STREET FRONTAGE OF ALL LOTS, TRACTS AND COMMON AREAS, IN WHICH TO INSTALL, LAY, CONSTRUCT, REVIEW, OPERATE AND MAINTAIN UNDERGROUND CONDUTTS, CABLES, PIPE AND WIRES WITH NECESSARY FOLLITIES AND OTHER EQUIPMENT FOR THE PUPPOSE OF SERVING THIS SUBJIVISION AND OTHER FORPERTY WITH ELECTRIC, TILEPHONE, AS THE PLAY OF THE

DRAINAGE EASEMENTS DESIGNATED ON THE PLAT ARE HEREBY RESERVED FOR AND GRANTED TO THE CITY OF MARYSVILLE, EXCEPT THOSE DESIGNATED ON THE PLAT AS PRIVATE EASEMENTS, TOGETHER WITH THE RIGHT OF INGRESS AND EGRESS AND THE RIGHT TO EXCAVATE, CONSTRUCT, OPERATE, MAINTAIN, REPAIR AND/OR REBUILD AN ENCLOSED OR OPEN CHANNEL STORM WATER CONVEYANCE SYSTEM AND/OR OTHER DRAINASE FACILITIES, UPON OR THROUGH THE DRAINAGE EASEMENT.

 PUBLIC UTILITY EASEMENTS SHOWN HEREON AND NOT MENTIONED IN THE EASEMENT PROVISIONS CONTAINED HEREIN ARE HEREBY DEDICATED TO THE CITY OF MARYSVILLE FOR ALL PURPOSES NOT INCONSISTENT WITH EASEMENTS OF THEIR GENERAL NATURE. THE CITY OF MARYSVILLE IS HEREBY RESPONSIBLE MAINTENANCE OF THE PUBLIC FACILITIES WITHIN SAID EASEMENTS.

3. PRIVATE DRAINAGE AND UTILITY EASEMENTS DESIGNATED ON THE PLAT ARE HEREPY RESERVED FOR AND GRANTED TO THE OWNERS OF THE LOTS HEREPY RESERVED FOR AND SENETTED LOTS ARE HEREBY RESPONSIBLE FOR THE MAINTENANCE OF THEIR RESPECTIVE FACILITIES WITHIN SAID EASEMENT.

TITLE RESTRICTIONS

1. THIS SITE IS SUBJECT TO THE COVENANTS, CONDITIONS, RESTRICTIONS, RECOTALS, RESERVATIONS, EASEMENTS, EASEMENT PROVISIONS, DEDICATIONS, BUILDING SETBACK LINES, NOTES AND STREMENTS, IF ANY, TO THE EXTENT THAT THE SAME ARE PERMITTED BY APPLICABLE STATE OR FEDERAL LAW AS DISCLOSED BY THE PLAT OF ROCK CREEK NORTH DIVISION 2, PHASE I RECORDED UNDER AUDITOR'S FILE NO. 201307245001.

RESTRICTIONS/CONDITIONS OF APPROVAL

1. NO BUILDING PERMITS WILL BE ISSUED UNTIL THE INFRASTRUCTURE HAS BEEN INSTALLED AND ACCEPTED BY THE CITY, THE PLAT RE-SURVEYED, RECORD DRAWINGS HAVE BEEN ACCEPTED, AND THE PLAT IS RE-RECORDED.

2. AFTER CONSTRUCTION AND PRIOR TO RE-RECORDING OF THE PLAT, A LETTER FROM THE PROJECT ENGINEER SHALL BE SUBMITTED TO THE CITY VEREYING FINAL PLAT GRADING HAS BEEN COMPLETED CONSISTENT WITH THE APPROVED CRADING PLANS AND THAT ALL RECOMMENDATIONS OUTLINED IN THE GEOTECHNICAL INVESTIGATION HAVE BEEN FOLLOWED AND THE FILL HAS BEEN PROPERLY PLACED.

3. AFTER CONSTRUCTION AND PRIOR TO RE—RECORDING OF THE PLAT, THE DEVELOPER SHALL PROVIDE A LETTER TO THE CITY FROM A CERTIFIED ARROBORST, STATING THAT ALL TREES IDENTIFIED ARE SAFE TO RETAIN AND HAVE NO VISIBLE DEFECTS WHICH CONSTITUTE A SAFETY HAZARA AFTER RECIVE AND APPROVAL BY THE CITY, ANY RECOMMENDATIONS OUTLINED IN THE ARBORIST REPORT WILL NEED TO BE FOLLOWED PRIOR TO RE—RECORDING OF THE FIRM PLAT APPROVAL.

4. AFTER CONSTRUCTION AND PRIOR TO RE-RECORDING OF THE PLAT, THE DEVELOPER SHALL PROVIDE A LETTER TO THE CITY FROM THE HEALTH DISTRICT, STATING THAT THEY HAVE NO OBJECTION TO THE FINAL PLAT RECORDING.

5. BUILDING ENVELOPS SHALL BE SHOWN ON THE RE-RECORDED PLAT AFTER THE LOCATION OF ALL INFRASTRUCTURE IS KNOWN.

6. THE LOTS WITHIN THIS SUBDIVISION WILL BE SUBJECT TO SCHOOL IMPACT MITIGATION FEES FOR THE MARTSVILLE SCHOOL DISTRICT NO. 25 TO BE DETERMINED BY THE CERTIFIED AMOUNT WITHIN THE BASE FEE SCHEDULE IN EFFECT AT THE TIME OF BUILDING PERMIT APPLICATION, AND TO BE COLLECTED PRIOR TO BUILDING PERMIT ISSUANCE, IN ACCORDANCE WITH THE PROVISIONS OF SCS 03.08EC.010.

7. MARYSVILLE MUNICIPAL CODE REQUIRES THE NEW LOT MITIGATION PAYMENTS IN THE AMOUNTS SHOWN BELOW FOR EACH SINGLE-FAMILY RESIDENTIAL BUILDING PERMIT:

\$3747,97 PER LOT FOR MITIGATION OF IMPACTS ON CITY STREETS FOR THE CITY OF MARYSVILLE SHALL BE PAID TO THE CITY. \$28.28 PER LOT FOR MITIGATION OF IMPACTS ON STATE HIGHWAYS PAID FOR THE CITY OF MARYSVILLE AND TRANSFERRED TO WSDOT, (WSDOT ID #34 - SR9 AT 108TH STREET NE). \$202.34 PER LOT (\$20,935.29 TOTAL) FOR MITIGATION OF IMPACTS ON CITY STREETS FOR THE CITY OF ARLINGTON PAID TO THE CITY, PROOF OF PAYMENT SHALL BE PROVIDED.

THESE PAYMENTS ARE DUE PRIOR TO OR AT THE TIME OF BUILDING PERMIT ISSUANCE FOR EACH SINGLE-FAMILY RESIDENCE. NOTICE OF THESE MITIGATION PAYMENTS SHALL BE CONTAINED IN ANY DEEDS INVOLVING THIS SUBDIVISION OF THE LOT(S) THEREIN. ONCE BUILDING PERMITS HAVE BEEN ISSUED ALL MITIGATION PAYMENTS SHALL

8. ALL NATIVE GROWTH PROTECTION AREAS (NGPA) SHALL BE LEFT PERMANENTLY UNDISTURBED IN A SUBSTANTALLY NATURAL STATE. NO CLEARING, GRADING, FILLING, BULLDING CONSTRUCTION OF REVACEMENT, OR ROBAD CONSTRUCTION OF ANY KIND SHALL GOOD, EXCEPT REMOVAL OF HAZAROUS TREES WHEN APPROVED BY THE CITY. ACTIVITIES AS SET FORTH IN CHAPTER '22E MMC ARE ALLOWED WHEN APPROVED BY THE CITY.

9. THE DEVELOPER SHALL PAY THE CITY OF MARYSWILLE \$48.82 PER NEW DWELLING UNIT AS MITIGATION FOR PARKS AND RECREATION IMPACTS IN ACCORDANCE WITH CHAPTER 222.0.20 May, PROVIDED, HOWEVER, THE DEVELOPER MAY ELECT TO POSTPONE PAYMENT OF THE MINGATION RECOURSEMENT UNITL ISSUANCE OF A BUILDING PERMIT FOR THAT LOT. THE ELECTION TO POSTPONE PAYMENT SHALL BE NOTED BY A COVENANT PLACED ON THE FACE OF THE RECORDED PLAT AND INCLUDED IN THE DEED FOR EACH AFFCITED LOT WITHIN THE SUBDIVISION.

10. THE SALE OR LEASE OF LESS THAN A WHOLE LOT IN ANY SUBDIVISION PLATTED AND FILED UNDER TITLE 22 OF THE MARYSMLE MUNICIPAL CODE IS EXPRESSLY PROHIBITED EXCEPT IN COMPLIANCE WITH TITLE 22 OF THE MARYSMLE MUNICIPAL CODE.

11. THE LOCATION AND HEIGHT OF ALL FENCES AND OTHER OBSTRUCTIONS WITHIN AN EASEMENT AS DEDICATED ON THIS PLAT SHALL BE SUBJECT TO THE APPROVAL OF THE DIRECTOR OF PUBLIC WORKS OR DESIGNEE.

12. THERE SHALL BE NO FURTHER SUBDIVISION OF ANY LOT WITHIN THIS PLAT WITHOUT RESUBMITTING FOR FORMAL PLAT PROCEDURE.

13. ANY LOT CONTAINING LESS THAN 5,000 SQUARE FEET IS REQUIRED TO COMPLY WITH THE SMALL LOT DESIGN STANDARDS AS SET FORTH IN CHAPTER 22C.010.310 MMC.

REFERENCES

THE PLAT OF ROCK CREEK RECORDED UNDER AUDITOR'S FILE NUMBER

THE PLAT OF THE RIDGE AT ROCK CREEK, PHASE ONE, RECORDED UNDER AUDITOR'S FILE NUMBER 2709195146.

3. THE PLAT OF BERRYWOODS PHASE I, RECORDED UNDER AUDITOR'S FILE NUMBER 200507255188.

4. THE PLAT OF BERRYWOODS PHASE II, RECORDED UNDER AUDITOR'S FILE 5. THE PLAT OF ROCK CREEK NORTH DIVISION 2, PHASE 1, RECORDED UNDER

AUDITOR'S FILE NUMBER 201307245001. 6. THE PLAT OF ROCK CREEK NORTH DIVISION 2, PHASE 2, RECORDED UNDER AUDITOR'S FILE NUMBER 2014022050030.

7. THE PLAT OF ROCK CREEK NORTH DIVISION 2, PHASE 3, RECORDED UNDER

LEGEND SECTION CORNER AS NOTED

QUARTER SECTION CORNER AS

FOUND MONUMENT AS NOTED

5/8" REBAR WITH PLASTIC CAP STAMPED "DRS 37555" SET PER REFERENCE 5, EXCEPT AS NOTED 0

BARBED WIRE FENCE



D.R. STRONG CONSULTING ENGINEERS

ENGINEERS PLANNERS SURVEYORS 620 7TH AVENUE KIRKLAND, WA 98033 O 425.827.3063 F 425.827.2423

www.drstrong.com



PROJECT NO. 11034

ZA 05-118415

26

FOUND 4" CONCRETE MONUMENT WITH

PUNCHED BRASS DISK STAMPED "WSI 16916

72ND PL NE

0.72

FOUND CONCRETE MONUMENT WITH PUNCHED 2" BRASS DISK DOWN

FOUND CONCRETE MONUMENT WITH PUNCHED 3" BRASS DISK

STAMPED "WSI 16916" DOWN 0.4' IN MONUMENT CASE, OCT, 03 AT SUBDIVISION CORNER

-FOUND CONCRETE MONUMENT WITH 3" BRASS DISK STAMPED WITH "X" DOWN 0.7' IN MONUMENT CASE.

O.B' IN MONUMENT CASE

OF CALC'D INT

D.R. STRONG CONSULTING ENGINEERS ENGINEERS PLANNERS SURVEYORS 620 7TH AVENUE KIRKLAND, WA 98033 O 425.827.3063 F 425.827.2425

www.drstrong.com

PROJECT NO. 11034

BSBL BUILDING SETBACK LINE

E.P. EASEMENT PROVISIONS

PDE PRIVATE STORM DRAINAGE EASEMENT

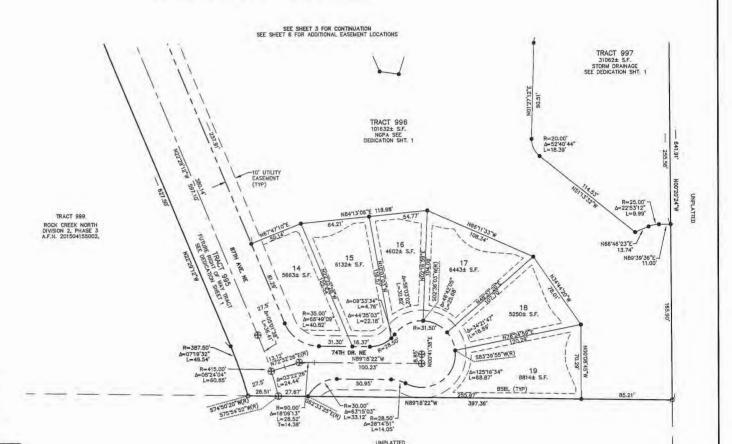
ROCK CREEK NORTH DIVISION 2, PHASE 5

A REPLAT OF TRACT 999, ROCK CREEK NORTH DIVISION 2, PHASE 1, A.F.N. 201307245001, A PORTION OF THE NW 1/4 OF THE NW 1/4, SEC. 25, TWP. 30N., RGE. 5E., W.M., CITY OF MARYSVILLE, SNOHOMISH COUNTY, WASHINGTON

RECORDING NO.

VOL/PG

SHEET 4 OF 6



NGO'07'04"W BETWEEN THE MONUMENTS FOUND IN PLACE AT THE WEST QUARTER CORNER AND NORTHWEST SECTION CORNER OF SECTION 25–39–5, PER THE PLAT OF ROCK CREEK, A.F.N. 200409155006

NORTH

GRAPHIC SCALE

BASIS OF BEARINGS

20' 40'

#### LEGEND

- MONUMENT PER REFERENCE 5, 6 OR 7, EXCEPT AS NOTED OTHERWISE
- STANDARD CITY OF MARYSVILLE MONUMENT WITH BRASS DISK STAMPED "DRS 37555" IN MONUMENT CASE TO BE SET FOLLOWING COMPLETION OF CONSTRUCTION OF SITE IMPROVEMENTS
- O 5/8" REBAR WITH PLASTIC CAP STAMPED "DRS 37555" SET PER REFERENCE 5, 6 OR 7, EXCEPT AS NOTED OTHERWISE
- 5/8" X 24" REBAR WITH PLASTIC CAP STAMPED "DRS 37555" TO BE SET FOLLOWING COMPLETION OF CONSTRUCTION OF SITE IMPROVEMENTS
- BSBL BUILDING SETBACK LINE
- PDE PRIVATE STORM DRAINAGE EASEMENT
- E.P. EASEMENT PROVISIONS



D.R. STRONG CONSULTING ENGINEERS ENGINEERS PLANNERS SURVEYORS 820 THA VENUE KIRKLAND, WA 98033 0 425.827.3903 F 425.827.2428

www.drstrong.com



PROJECT NO. 11034

VOL/PG RECORDING NO. ROCK CREEK NORTH DIVISION 2, PHASE 5 A REPLAT OF TRACT 999, ROCK CREEK NORTH DIVISION 2, PHASE 1, A.F.N. 201307245001, SHEET 5 OF 6 A PORTION OF THE NW 1/4 OF THE NW 1/4, SEC. 25, TWP. 30N., RGE. 5E., W.M., CITY OF MARYSVILLE, SNOHOMISH COUNTY, WASHINGTON TR. 996 TRACT 998 BERRYWOODS PHASE II, A.F.N. 200701235061 TR. 992 BERRYWOODS PHASE I. A.F.N. 200507255188 -TRACT 999 FOUND 1/2" REBAR WITH PLASTIC CAP STAMPED "G4-INC 30450" 0.4'W. X 0.1'N. OF SUBDIVISION CORNER 15-5 N88'47'32"W 658.88\* R=442.50'-Δ=03°22'08" L=26.02 5.5' PDE TO THE ROCK CREEK NORTH DIVISION 2 H.O.A. SEE E.P. 3, SHEET 2 2 5 6, SEE E.P. 3, SHEET 2 10 05 -17.50 LO 15' WATER EASEMENT 11 5.5' PDE TO THE ROCK-CREEK NORTH DIVISION 2 H.O.A. SEE E.P. 3, SHEET 2 HL48 -15' PDE TO LOTS 9, 10 AND 11, SEE E.P. 3, SHEET 2 PR. 15' PDE TO-LOT 7, SEE E.P. 3, SHEET 2 -10' UTILITY EASEMENT 15' PDE TO LOTS 1 AND 2, SEE E.P. 3, SHEET 2 75TH DR. NE 12 TRACT 999 ROCK CREEK NORTH DIVISION 2, PHASE 3 A.F.N. 201504155002, C2 BUTH 不 20' PDE TO THE ROCK CREEK NORTH DIVISION 2 H.O.A. SEE E.P. 3, SHEET 2 13 NORTH GRAPHIC SCALE 20' 40' TRACT 996 1 INCH = 40 FT. TRACT 997 -10' UTILITY EASEMENT (TYP) BASIS OF BEARINGS NOOTO'O4"W BETWEEN THE MONUMENTS FOUND IN PLACE AT THE WEST QUARTER CORNER AND NORTHWEST SECTION CORNER OF SECTION 25-30-5, PER THE PLAT OF ROCK CREEK, A.F.N. 200409155006 SEE SHEET 6 FOR CONTINUATION SEE SHEET 3 FOR LOT DIMENSIONS LEGEND MONUMENT PER REFERENCE 5, 6 OR 7, EXCEPT AS NOTED OTHERWISE STANDARD CITY OF MARYSVILLE MONUMENT WITH BRASS DISK STAMPED "DRS 37555" IN MONUMENT CASE TO BE SET FOLLOWING COMPLETION OF CONSTRUCTION OF SITE IMPROVEMENTS 0 O 5/8" REBAR WITH PLASTIC CAP STAMPED "DRS 37555" SET PER REFERENCE 5, 6 OR 7, EXCEPT AS NOTED OTHERWISE 5/8" X 24" REBAR WITH PLASTIC CAP STAMPED "DRS 37555" TO BE SET FOLLOWING COMPLETION OF CONSTRUCTION OF SITE IMPROVEMENTS BSBL BUILDING SETBACK LINE D.R. STRONG PDE PRIVATE STORM DRAINAGE EASEMENT CONSULTING ENGINEERS E.P. EASEMENT PROVISIONS ENGINEERS PLANNERS SURVEYORS 620 TTH AVENUE KIRKLAND, WA 98033 O 425.827.3063 F 425.827.2423 www.drstrong.com PROJECT NO. 11034 A.F.N. ZA 05-118415

VOL/PG RECORDING NO. ROCK CREEK NORTH DIVISION 2, PHASE 5 A REPLAT OF TRACT 999, ROCK CREEK NORTH DIVISION 2, PHASE 1, A.F.N. 201307245001, SHEET 6 OF 6 A PORTION OF THE NW 1/4 OF THE NW 1/4, SEC. 25, TWP. 30N., RGE. 5E., W.M., CITY OF MARYSVILLE, SNOHOMISH COUNTY, WASHINGTON SEE SHEET 5 FOR CONTINUATION SEE SHEET 4 FOR LOT DIMENSIONS TRACT 997 TRACT 996 TRACT 999 TO' PDE TO THE ROCK CREEK NORTH DIVISION 2 H.O.A, SEE E.P. 3, SHEET 2 ROCK CREEK NORTH DIVISION 2, PHASE 3 A.F.N. 201504155002, 14 15 16 15' PDE LOT SEE E.P. SHEET 18 -15' PDE TO LOT 19, SEE E.P. 3, SHEET 2 74TH DR. NE NORTH GRAPHIC SCALE UNPLATTED 1 INCH = 40 FT. BASIS OF BEARINGS NOO'07'04"W BETWEEN THE MONUMENTS FOUND IN PLACE AT THE WEST QUARTER CORNER AND NORTHWEST SECTION CORNER OF SECTION 25-30-5, PER THE PLAT OF ROCK CREEK, A.F.N. 200409155006 LEGEND MONUMENT PER REFERENCE 5, 6 OR 7, EXCEPT AS NOTED OTHERWISE STANDARD CITY OF MARYSVILLE MONUMENT WITH BRASS DISK STAMPED "DRS 37555" IN MONUMENT CASE TO BE STF FOLLOWING COMPLETION OF CONSTRUCTION OF SITE IMPROVEMENTS O 5/8" REBAR WITH PLASTIC CAP STAMPED "DRS 37555" SET PER REFERENCE 5, 6 OR 7, EXCEPT AS NOTED OTHERWISE 5/8" X 24" REBAR WITH PLASTIC CAP STAMPED "DRS 37555" TO BE SET FOLLOWING COMPLETION OF CONSTRUCTION OF SITE IMPROVEMENTS BSBL BUILDING SETBACK LINE

D.R. STRONG CONSULTING ENGINEERS

ENGINEERS PLANNERS SURVEYORS 620 7TH AVENUE KIRKLAND, WA 98033 O 425.827.3069 F 425.827.2423

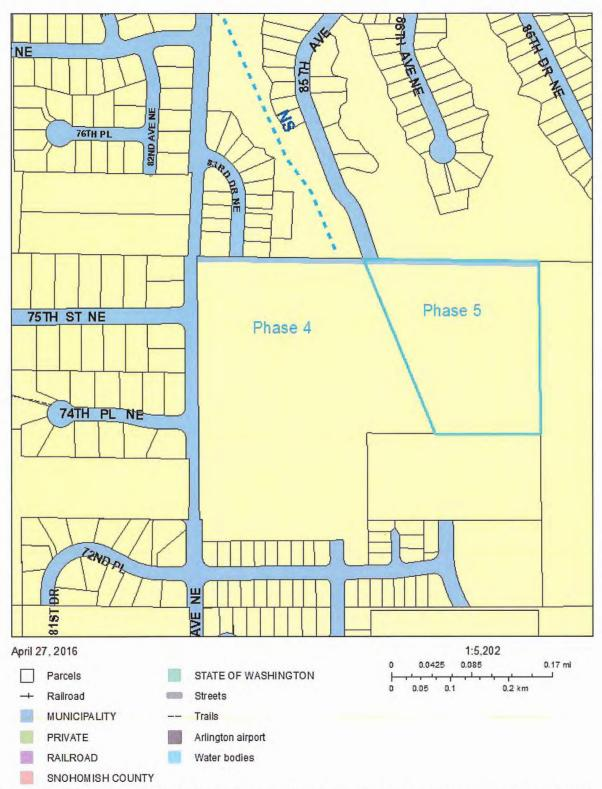
www.drstrong.com

PROJECT NO. 11034

ZA 05-118415

PDE PRIVATE STORM DRAINAGE EASEMENT E.P. EASEMENT PROVISIONS

A.F.N.



THE CITY OF MARYSYLLE DISCLAIMS ANY WARRANTY OF MERCHANTABILITY OR WARRANTY OF FITNESS OF THIS DATA FOR ANY PARTICULAR PURPOSE, EITHER EXPRESSED OR IMPLIED.

Form - Security for Performance - Improvement Bond

Amount \$ 1,132,	,841.30	
------------------	---------	--

Bond	No.	7581475
Doma	INO.	/ JOITT/

# IMPROVEMENT BOND (Security for Performance)

KNOW ALL MEN BY THESE PRESENTS, that we, Harbour Homes, LLC (developer) as Principal, and Developers Surety and Indemnity Company and surety), duly authorized to do surety business in the State of Washington, as Surety, are jointly and severally held and bound unto the CITY OF MARYSVILLE in the sum of One Million One Hundred Thirty Two\*(\$ 1,132,841.30 ) for the payment of which we jointly and severally bind ourselves, our heirs, executors, administrators, successors and assigns, firmly by these presents.

\*Thousand Eight Hundred Forty One and 30/100ths

THE CONDITION OF THIS BOND IS SUCH THAT, WHEREAS, the above named Principal is obligated to the CITY to complete improvements as next set out by the deadline stated:

public right of way a	Description of Improvements: nd in areas to be dedicated to the City of Marysville	
public right of way a	in in areas to be dedicated to the city of marysyme	
	Deadline for Completion:	
	36 months	

NOW, THEREFORE, the condition of this obligation is such, that if the above Principal shall well and truly perform said obligation(s) (the "work") by the deadline stated or any extension of said term that may be granted by the City, with or without notice to the Surety, this obligation shall be void, otherwise it shall remain in full force and effect jointly and severally as to principal and surety.

In the event that the principal does not complete the work by the deadline to City standards, then the Surety shall within thirty days of demand from the City make a written commitment to the City that it will either:

- (a) Remedy the default itself with reasonable diligence pursuant to a time schedule acceptable to the City, or
- (b) Tender to the City within an additional fifteen (15) days the amount necessary, as determined in good faith by the City, for the City to remedy the default, up to the total

1

amount of this Bond. Said estimate shall include reasonable City administrative overhead costs, legal costs and attorney's fees.

Upon completion of the duties of the Surety under either of the options above, the surety shall then have fulfilled its obligations under this Bond, except that if option (b) above is elected by the Surety, and the City's actual costs exceed the estimate, Surety shall pay the City such excess up to the maximum amount of this Bond. Under option (b) City shall notify the surety of the actual cost of the remedy. In the event the City's estimate exceeded the City's actual costs (including administrative overhead costs, legal costs and attorney's fees) the City shall return such excess to the Surety without interest.

This bond and security for performance also shall extend to and secure all of the City's administrative overhead costs and all legal costs and reasonable attorneys fees incurred by City in seeking and securing performance by the principal, the surety and any other obligated party to the maximum value or penal sum of this bond.

In the event of any ambiguity concerning the obligation herein, this Bond and Security for performance shall be construed, interpreted and enforced in accordance with the intent and the provisions of Chapter 19.51 Marysville Municipal Code.

IN WITNESS WHEREOF, the signature of the said Prin	
the name of the Surety is hereto affixed binding them to	this obligation this 8th day
of April , 2016 .	
	RETY:
Harbour Homes, LLC Deve	elopers Surety and Indemnity Company
Khulf Nethen Isa/hon	avampas
George Neffner - Secretary Freasurer Japan	M. Roy, Attorney-in-Fact

#### POWER OF ATTORNEY FOR DEVELOPERS SURETY AND INDEMNITY COMPANY INDEMNITY COMPANY OF CALIFORNIA

PO Box 19725, IRVINE, CA 92623 (949) 263-3300

KNOW ALL BY THESE PRESENTS that except as expressly limited, DEVELOPERS SURETY AND INDEMNITY COMPANY and INDEMNITY COMPANY OF CALIFORNIA, do each hereby make, constitute and appoint:

\*\*\*Jana M. Roy, Guy P. Armfield, Scott McGilvray, Jill A. Boyle, Elizabeth R. Hahn, Susan B. Larson, Scott Fisher, Deanna M. French, Roger Kaltenbach, Ronald J. Lange, Mindee L. Rankin, John R. Claeys, jointly or severally\*\*\*

as their true and lawful Attorney(s)-in-Fact, to make, execute, deliver and acknowledge, for and on behalf of said corporations, as sureties, bonds, undertakings and contracts of suretyship giving and granting unto said Attorney(s)-in-Fact full power and authority to do and to perform every act necessary, requisite or proper to be done in connection therewith as each of said corporations could do, but reserving to each of said corporations full power of substitution and revocation, and all of the acts of said Attorney(s)-in-Fact, pursuant to these presents, are hereby ratified and confirmed.

This Power of Attorney is granted and is signed by facsimile under and by authority of the following resolutions adopted by the respective Boards of Directors of DEVELOPERS SURETY AND INDEMNITY COMPANY and INDEMNITY COMPANY OF CALIFORNIA, effective as of January 1st, 2008.

RESOLVED, that a combination of any two of the Chairman of the Board, the President, Executive Vice-President, Senior Vice-President or any Vice President of the corporations be, and that each of them hereby is, authorized to execute this Power of Attorney, qualifying the attorney(s) named in the Power of Attorney to execute, on behalf of the corporations, bonds, undertakings and contracts of suretyship; and that the Secretary or any Assistant Secretary of either of the corporations be, and each of them hereby is, authorized to attest the execution of any such Power of Attorney;

RESOLVED, FURTHER, that the signatures of such officers may be affixed to any such Power of Attorney or to any certificate relating thereto by facsimile, and any such Power of Attorney or certificate bearing such facsimile signatures shall be valid and binding upon the corporations when so affixed and in the future with respect to any bond, undertaking or contract of suretyship to which it is attached.

IN WITNESS WHEREOF, DEVELOPERS SURETY AND INDEMNITY COMPANY and INDEMNITY COMPANY OF CALIFORNIA have severally caused these presents to be signed by their respective officers and attested by their respective Secretary or Assistant Secretary this January 29, 2015.

By: Daniel Young, Senior Vice-President

Mark Lansdon, Vice-President





A notary public or other officer completing this certificate verifies only the identity of the individual who signed the document to which this certificate is attached, and not the truthfulness, accuracy, or validity of that document.

State of California County of Orange

On \_\_\_\_\_ January 29, 2015

before me,

Lucille Raymond, Notary Public Here Insert Name and Title of the Officer

personally appeared

Daniel Young and Mark Lansdon

Name(s) of Signer(s)

LUCILLE RAYMOND
Commission # 2081945
Notary Public - California
Orange County
My Comm. Expires Oct 13, 2018

Place Notary Seal Above

who proved to me on the basis of satisfactory evidence to be the person(s) whose name(s) is/are subscribed to the within instrument and acknowledged to me that he/she/they executed the same in his/her/their authorized capacity(ies), and that by his/her/their signature(s) on the instrument the person(s), or the entity upon behalf of which the person(s) acted, executed the instrument.

I certify under PENALTY OF PERJURY under the laws of the State of California that the foregoing paragraph is true and correct.

WITNESS my hand and official seal.

Signature .

Lucille Raymond, Notary Public

#### CERTIFICATE

The undersigned, as Secretary or Assistant Secretary of DEVELOPERS SURETY AND INDEMNITY COMPANY or INDEMNITY COMPANY OF CALIFORNIA, does hereby certify that the foregoing Power of Attorney remains in full force and has not been revoked and, furthermore, that the provisions of the resolutions of the respective Boards of Directors of said corporations set forth in the Power of Attorney are in force as of the date of this Certificate.

This Certificate is executed in the City of Irvine, California, this

8th

day of -AT

2016

By: Cassie J. Berrisford

Cassie J. Berrisford, Assistant Sedietary